CRITICAL RESPONSE GROUP

America's Common Operating Picture®






Building Collaboration Through Content

Critical Response Group is built on the

foundation that when we all speak the same language, we work better. Through critical incident mapping, we ensure that emergency response personnel and internal teams are all operating from a unified understanding of a place: the site-specific nomenclature, the exact features of the location, and more. This common operating picture saves critical moments in an emergency, which can save lives.



(732) 779-4393 info@crgplans.com www.CRGplans.com (#)

Collaborative Response Graphic® (CRG®)

Demo High School 123 West School St, Smithtown, NJ 0000

CRGs are simple visual communication and collaboration tools, useable under stress, to coordinate emergency response both outside and inside a building. CRGs enhance response time and improve command and control during an incident through common language and unified points of reference between internal teams and response units.

Explore CRG by visiting our site: www.crgplans.com

America's Most Trusted Provider of Indoor Mapping Solutions

- Our solutions are validated by thousands of real-world incidents under the most stressful conditions, and are deployed across the United
- States to protect schools, businesses, hospitals, and other critical infrastructure. Our team of former military Special Operations veterans
 - and retired public safety executives ensure the solution is fully implemented into preexisting software platforms used by public safety.







Copyright © 2024 Critical Response Group, Inc.


CRITICAL RESPONSE GROUP

America's Common Operating Picture®




Creating a Unified Map, Inside and Out

CRGs combine a gridded reference system, high-resolution imagery, floor plans, and critical features within a building and surrounding exterior areas to create a communication tool that is



usable in a crisis and accessible by first responders through any preexisting software platform or smart device.

- Grid & Template
- Key Landmarks & Critical Features (AED, Gas, etc)
- Site Specific Labels and Nomenclature
- Highlighted Hallways, Stairwells, Doors, Exits
- GeoRelevant Integrated Floorplans
- Best Available Aerial Imagery







Technologies Deployed by Public Safety

CRGs seamlessly integrate **into the technology platforms public safety professionals deploy and trust**, which ensures that our maps are always there when needed.

Integrating With Existing Technologies Deployed by Schools and other Facilities

CRGs layer geo-relevance **into the existing safety platforms used at any location,** including emergency alert platforms, shot detection systems, and more.



Explore all of our integrations at crgplans.com/integrations







Copyright © 2023 Critical Response Group, Inc.